

# Cadboro Bay LOCAL AREA PLAN



**Transportation Workshop** February 26, 2019




# Transportation in Saanich

- Our Services
- Statistics
- The Transportation Network
- Design Guidelines and Principals
- Engineering Capital Investments
- Active Transportation Plan

# What services do we provide?

- Operations and maintenance
- Long range planning
- Design and construction of new and replacement assets




# Transportation Statistics

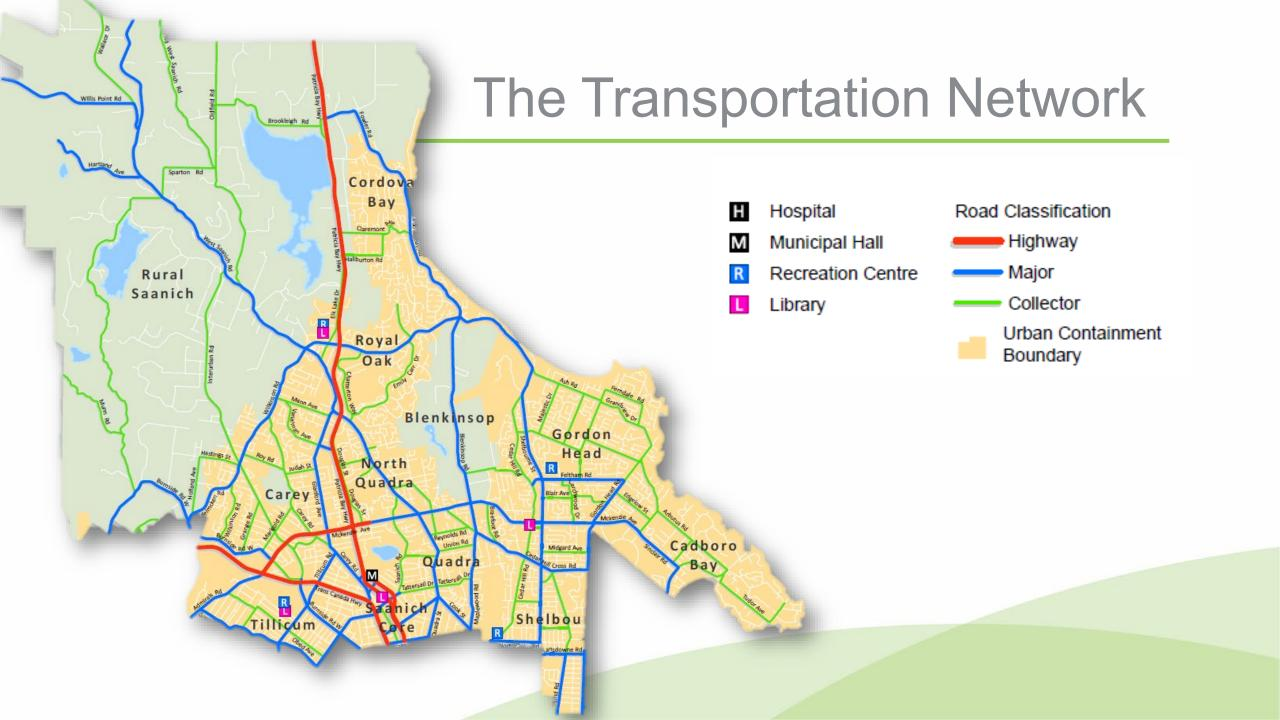


- \$468 million total asset value
- 570 km of roadways
- 260 km of sidewalks
- 160 km of cycling lanes
- 40 vehicle and pedestrian bridges
- 81 Traffic Signals
- 9,000 Streetlights
- Approximately 20,000 traffic signs


# Transportation Statistics




- 800 Transportation enquiries annually
  - Sidewalk requests
  - Parking enquiries
  - Boulevard issues
  - Traffic volume and speed complaints
  - Approximately 50 go to ATC
- 5,000 Operations and maintenance calls for service
  - Sign vandalism (traffic, x-walk, street, parking, etc)
  - Potholes
  - Street light issues
  - Street sweeping

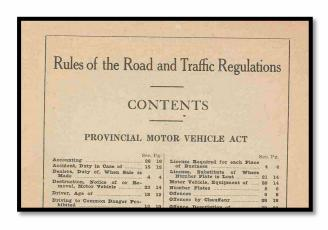


# Transportation Design Guidelines














THE CORPORATION OF THE DISTRICT OF SAANICH
BYLAW NO. 8382

TO REGULATE THE STREETS AND TRAFFIC WITHIN
THE MUNICIPALITY OF SAANICH

The Municipal Council of The Corporation of the District of Saanich enacts as follows:
This Bylaw is divided into six parts as follows:

PART I INTERPRETATION
PART II TRAFFIC REGULATIONS
PART III GENERAL STREET REGULATIONS
PART IV DIMENSIONS AND LOADS
PART V SECUREMENT OF VEHICLE LOADS
PART VI OFFENCES AND PENALTIES

### The Influence of Data

72 Hour Volume and Speed Counts

Saanich Police Accident Data

Peak Hour Turning Counts


ICBC Accident
Data

Saanich Police Speed Reader Board Data

Bikemaps.org

Manual Pedestrian Counts

**Cycling Counts** 



- Identify issues
- Track and identify trends
- Adjudicate complaints
- Select appropriate solutions
- Apply consistent treatments
- Plan for maintenance
- Prioritize investments

# **Engineering Capital Investments**



#### **Facilities**

- Fire halls
- Police station
- Parks & Public Works
- Community facilities
- Libraries
- Municipal hall



#### **Transportation**

- Sidewalks
- Bike routes
- Bus stops
- Traffic signals
- Bridges & structures
- Roads



#### <u>Underground Infrastructure</u>

- Sewer, water, drain mains
- Pump stations
- Reservoirs
- Service connections
- Fire Hydrants



# Transportation



#### **Council / Corporate Policies**

- Official Community Plan (39 policies)
- Strategic Plan C2, C7, F4
- Active Transportation Plan

#### **Guiding Principles**

- Encourage walking, cycling, and public transit as preferred transportation options
- Provide safe and active routes to school
- Maintain infrastructure in acceptable condition

#### **Investment Strategies**

 Leverage grant funding (Strategic Priority Fund, BikeBC, ICBC Road Improvement Program)



# Transportation



#### Managing the Transportation network (\$10.1M)

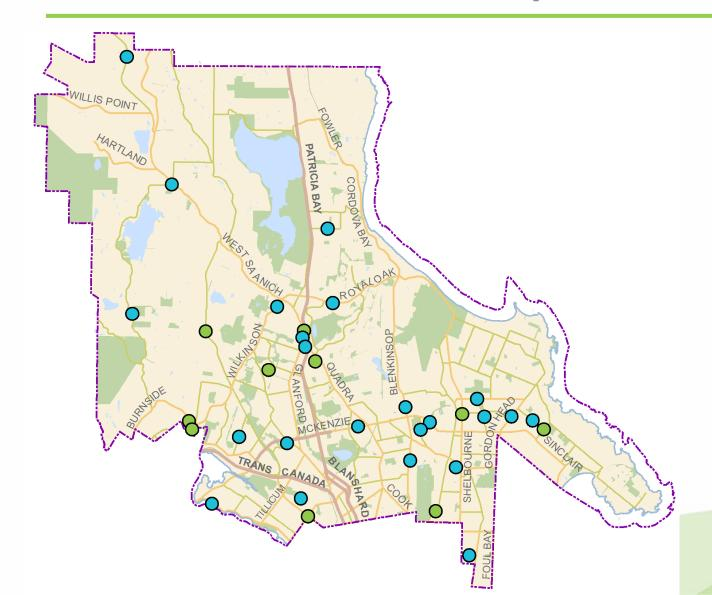
- Reconstructing sidewalks
- Upgrading curb ramps
- Repaving streets
- Replacing a traffic signal
- Upgrading streetlights
- Replacing a bridge

#### **Expanding Sustainable Transportation Capacity (\$4.0M)**

- Building new sidewalks
- Implementing bike routes
- Installing new crosswalks / signals
- Upgrading bus stops

# Transportation





#### 2018 Carry Forward

- Finnerty complete street upgrade
- Wilkinson bike lanes and sidewalk upgrade
- Cedar Hill at Doncaster crosswalk

#### **2019 Major Projects**

- Shelbourne Phase 1
- West Saanich streetscape upgrades
- Prospect Lake / West Saanich / Sparton Intersection Improvements

# #moving saanich saanich



OUR 30 YEAR ACTIVE TRANSPORTATION PLAN

#### Vision

#### MOVING SAANICH FORWARD VISION STATEMENT



Walking, cycling and transit are safe, convenient and enjoyable ways to move around Saanich, and are a common part of everyday life for all residents and visitors.

Saanich has a complete network of walking and cycling facilities that is universally accessible and comfortable for people of all ages and abilities and connects all Centres, Villages, Neighbourhoods, and other key destinations including transit facilities.

Walking, cycling and transit are key contributors to Saanich's economic vibrancy, cultural and recreational experiences, social well-being, natural environment, physical beauty, and neighbourhood and social connections. 99



#### Goals

- Build a culture for active transportation.
- Observe a significant shift to active modes of transportation.

- Improve safety for people using active transportation modes.
- Create more connections and places for walking and cycling.









#### **ACTIVE TRANSPORTATION TARGET 1**

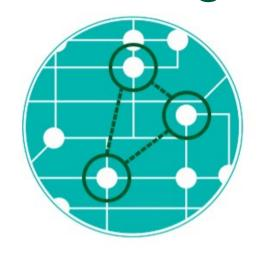
bb Double the proportion of all trips made by active transportation



#### **ACTIVE TRANSPORTATION TARGET 2**

Work Towards Zero Traffic-Related Fatalities or Serious Injuries

## **Strategies and Actions**



#### CONNECTIONS

Establish a complete, connected and high-quality active transportation network throughout Saanich



#### **CONVENIENCE**


Make walking, cycling and taking transit convenient and viable forms of transportation



#### **CULTURE**

Make walking, cycling and taking transit a normal part of everyday life in the District of Saanich





# Connections – 7 Strategies

Strategy 1A: Expand and Enhance the Sidewalk Network

Strategy 1B: Expand and Enhance the Bicycle Network

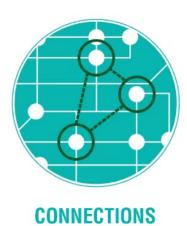
Strategy 1C: Expand and Enhance Pathways and Trails

Strategy 1D: Improve Intersections and Crossings

Strategy 1E: Encourage Active Transportation in Rural Saanich

Strategy 1F: Improve Regional Connections

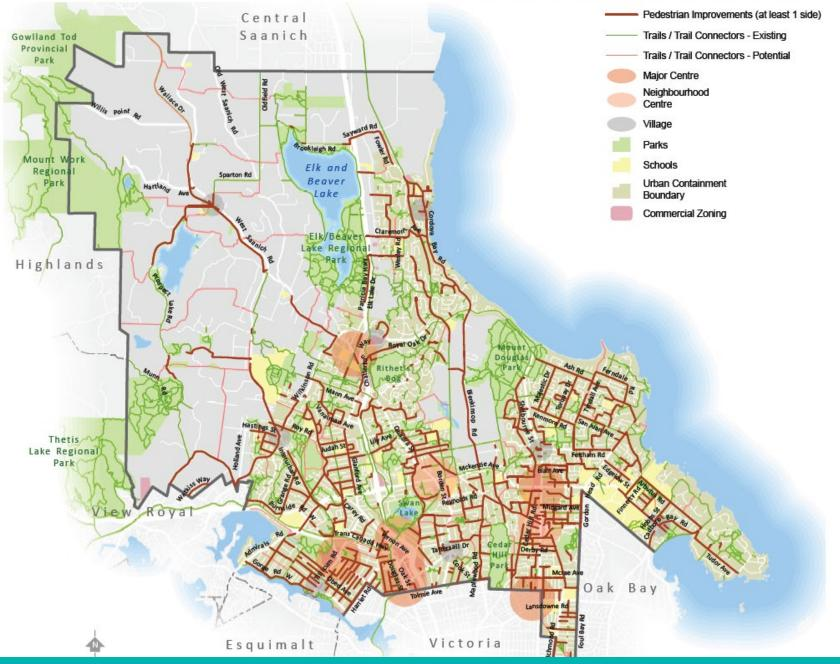
Strategy 1G: Improve Transit Access and User Experience



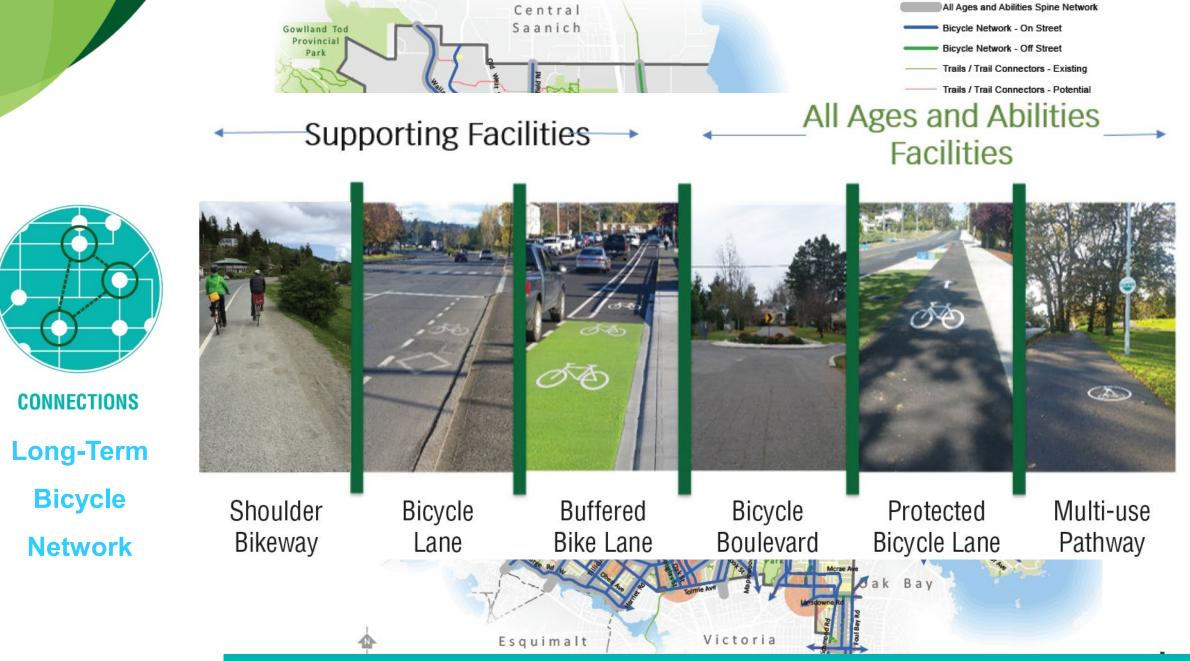
**Long-Term** 

**Sidewalk** 

**Network** 



Strategy 1A: Expand and Enhance the Sidewalk Network



Strategy 1B: Expand and Enhance the Bicycle Network



# Convenience – 5 Strategies

Strategy 2A: Ensure Infrastructure is Accessible for All Users

Strategy 2B: Provide More Bicycle Parking and Other End-of-Trip Facilities

Strategy 2C: Ensure Land Use Supports Active Transportation

Strategy 2D: Create Great Places and Streets

Strategy 2E: Maintain the Active Transportation Network



# Culture – 7 Strategies

**CULTURE** 

Strategy 3A: Support and Encourage Walking and Cycling for People of All Ages

Strategy 3B: Encourage Public Health and Active Living

Strategy 3C: Improve Wayfinding, Signage and Trip Planning

Strategy 3D: Improve Education and Awareness

Strategy 3E: Increase Marketing and Communications

Strategy 3F: Support Economic Development and Tourism

Strategy 3G: Monitor Active Transportation Trips, Investments and Initiatives

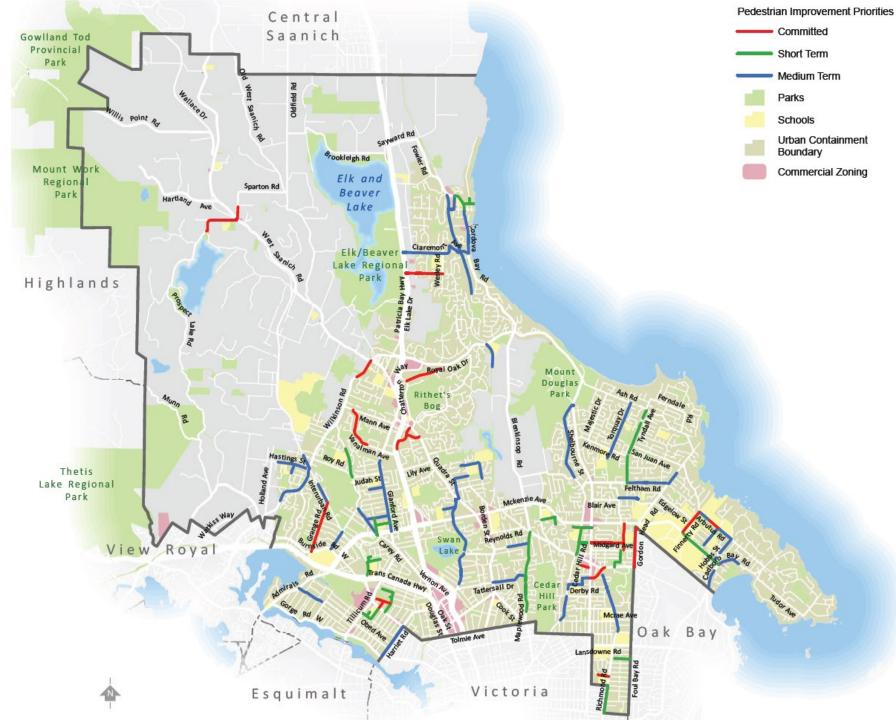
ACTIONS FOR CULTURE	TIMEFRAME			METHOD OF IMPLEMENTATION			RESPONSIBILITY		GOALS
	SHORT	MEDIUM	LONG	CAPITAL	OPERATIONS + MAINTENANCE	POLICY + PROGRAMMING	PRIMARY	SECONDARY	001120
		STRATEGY	/ 3D: IMPR	OVE EDUCATION	N AND AWAREN	IESS			
Action 3D.1: Celebrate the installation of walking and cycling facilities with grand openings and events throughout the year.		Ongoing				<b>~</b>	Engineering	Communica- tions	1, 2
Action 3D.2: Ensure a portion of project funding is allocated to education, awareness and encouragement.	Ongoing					✓	Engineering		1, 2
Action 3D.3: Partner with ICBC, police and the CRD in the development of road safety awareness campaigns for all road users.	✓	✓				<b>~</b>	Partners	Engineering	1, 3
Action 3D.4: Ensure District bylaws and posted speed limits are enforced.		Ongoing				✓	District Bylaw Officers, Saanich Police	Engineering	3
Action 3D.5: Support initiatives to make changes and update the Provincial Motor Vehicle Act.	✓	✓				✓	CRD	Engineering	1, 3
	ST	RATEGY 3E	: INCREASE	MARKETING A	ND COMMUNIC	CATIONS			
Action 3E.1: Use the Moving Saanich Forward brand as a recognizable visual identity and expand information on website.	Ongoing					<b>~</b>	Communica- tions	Engineering	1, 2
Action 3E.2: Use community-wide campaigns to deliver positive messaging to promote active transportation.	Ongoing					✓	Engineering		1, 2
Action 3E.3: Work with partners to develop and provide community based travel marketing programs to encourage people to walk, bike and use transit.	Ongoing					<b>√</b>	Partners	Engineering	1, 2



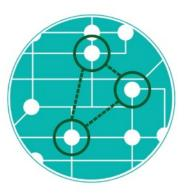
**Sidewalk** 

**Network** 

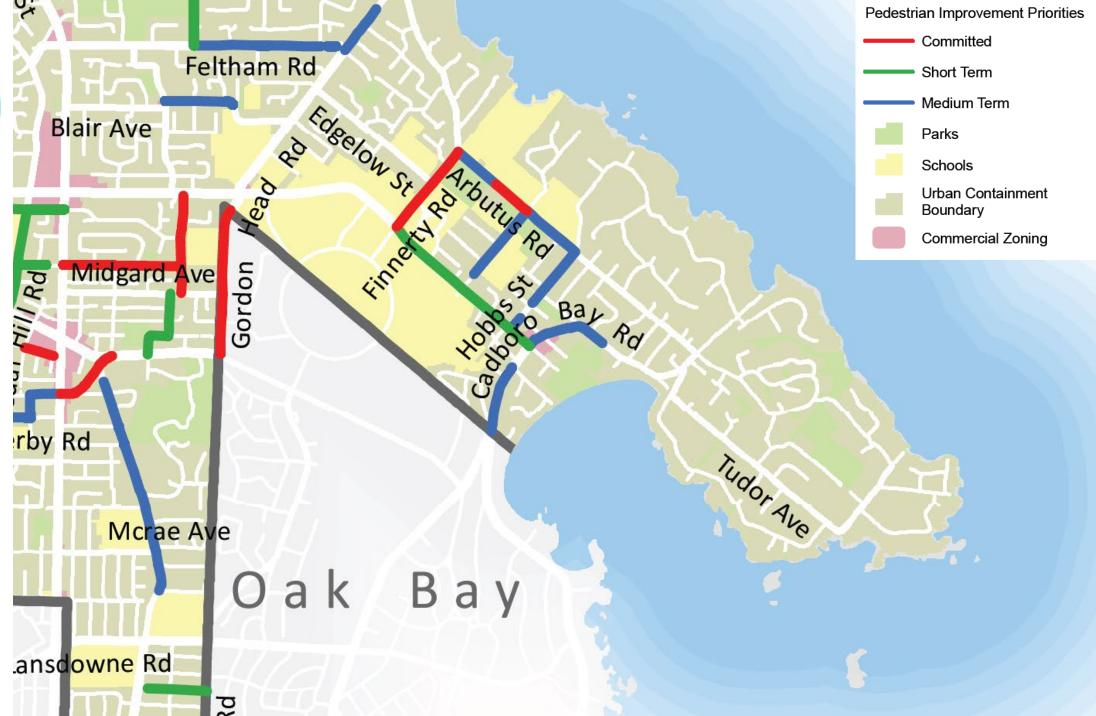
**Priorities** 







Sidewalk Network Priorities

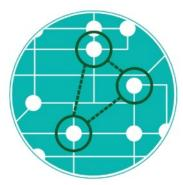




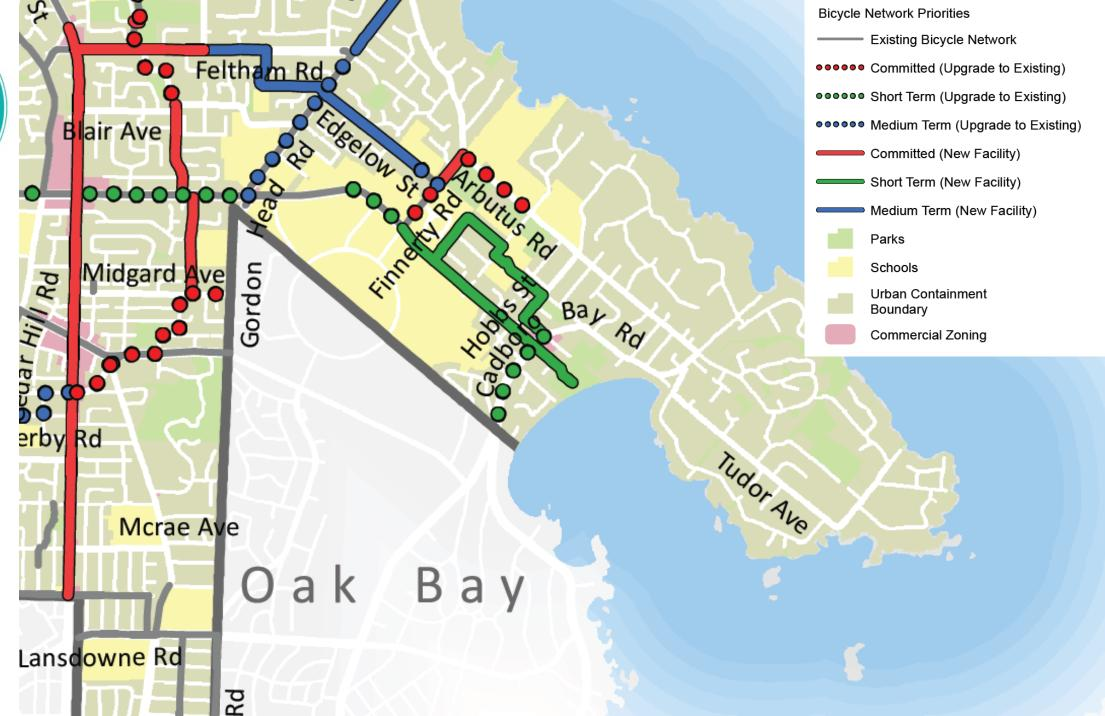
Bicycle
Network
Priorities







Bicycle
Network
Priorities







**Jubilee Local Area Transit Plan** 

Cadboro Bay Local Area Plan February 2019

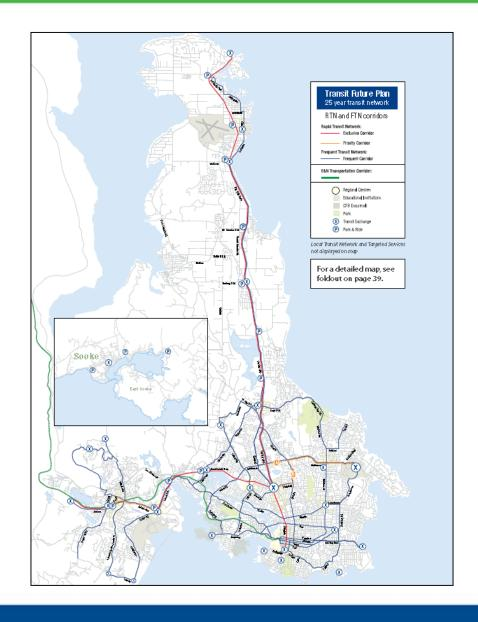
#### Transit Future Plan

BC Transit developed a 25-year transit plan for the region

The Plan uses four layers of transit service to tailor transit to community needs:

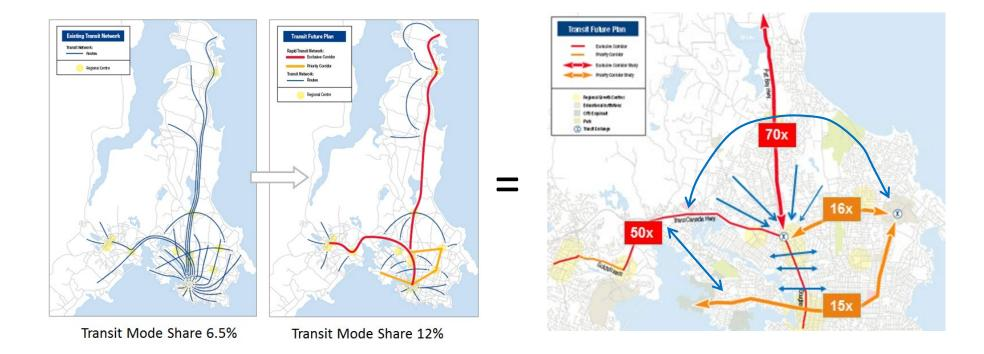
- Rapid Transit
- Frequent Transit
- Local Transit
- Targeted Services

Identified strategic changes to the transit network and supporting infrastructure





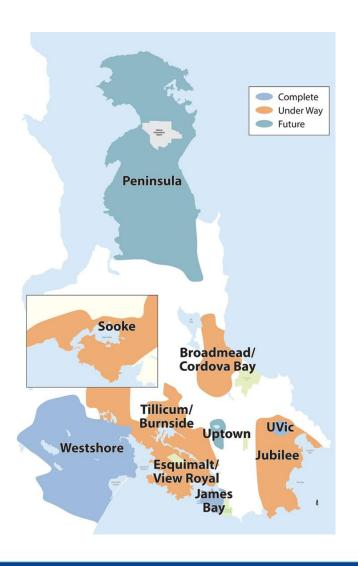
#### **Transit Future Plan**





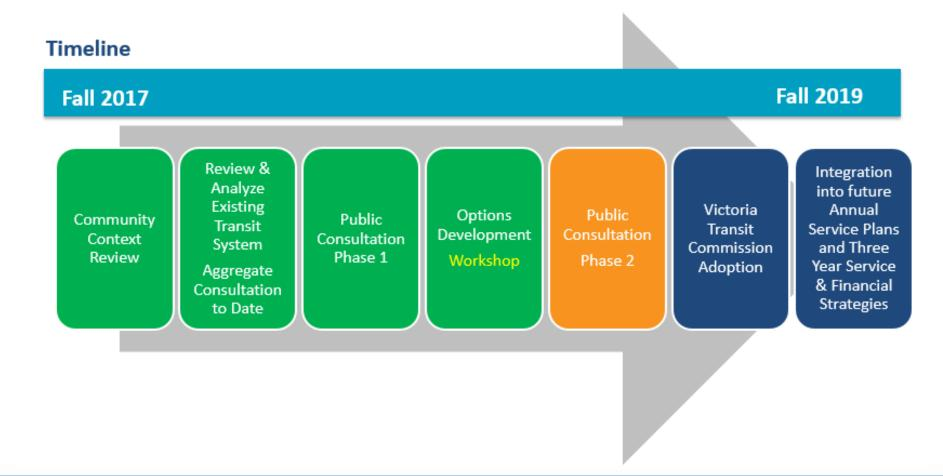
#### Local Area Transit Plans

- Completing 9 Local Area Transit Plans 5 plans underway currently
- Define service and infrastructure strategies for specific areas, neighbourhoods or sub-regions served
- Provide guidance to the development of the Three Year Service and Financial Strategy and future Annual Service Plans





#### Local Area Planning Process






#### What we've heard

- Desire for better local service to key locations within Oak Bay and connects North and South Oak Bay
- 2. Desire for improved frequency on Frequent Transit Network Corridors
- 3. Desire for a transit hub to provide more local and regional connections
  - Desire for more choices to travel to destinations without going downtown
  - Preference to transfer to more direct service rather than travel on circuitous routes



#### What's next?




Monday March 11 UVic – Student Union Building 10am-12:30pm

Monday March 11
Oak Bay Recreation Centre
3-6pm

Tuesday March 12 Royal Jubilee Hospital 10am-1pm

Wednesday March 13 Camosun College Lansdowne Campus (Fisher Foyer) 1-4pm





#### **Contact:**

Lindsay Taylor Senior Transit Planner <u>lindsay\_taylor@bctransit.com</u>



